

Jonathan Glenn

From:	Jonathan Glenn
Sent:	Monday, December 20, 2021 12:58 PM
То:	joe.stahlman@sni.org
Cc:	Debias, Erin; Merks, Ashley; Jennifer Broush; Jason Palonis
Subject:	Ohio Valley Connector Expansion Project (cultural resources)
Attachments:	2021_12_20 - OVCX letter - Tribal submit - Seneca Nation (Stahlman, THPO).pdf

Dr. Stahlman,

Equitrans, L.P. (Equitrans) recently sent you a letter introducing a new proposed natural gas project, the Ohio Valley Connector Expansion Project (Project). Equitrans will be seeking a Certificate of Public Convenience and Necessity from the Federal Energy Regulatory Commission (FERC) pursuant to Section 7(c) of the Natural Gas Act (NGA) as amended, authorizing Equitrans to construct and operate the proposed Project.

Attached is a letter with a Project description and Project location maps. A hardcopy of the letter has also been mailed to your office. This informational letter is being provided as part of the initial consultation process in accordance with Section 106 of the National Historic Preservation Act (36 CFR 800.2). While these regulations allow companies or consultants to gather information, FERC ultimately will be responsible for determinations. Additionally, FERC ultimately will be responsible for establishing a government-to-government relationship.

On behalf of Equitrans, GAI Consultants, Inc. would like to take this opportunity to invite you to participate in the review of this Project during FERC's filing process. We look forward to your involvement and appreciate your cooperation.

Sincerely,

Jonathan Glenn, M.A., RPA Cultural Resources Manager Office 412.399.5191 Mobile 412.735.9970 GAI Consultants, Inc., 385 East Waterfront Drive, Homestead, PA 15120-5005 Facebook | LinkedIn | Twitter | YouTube | News & Insights | gaiconsultants.com (412-476-2000)

GAI Consultants

ENGINEERING, PLANNING, AND ENVIRONMENTAL CONSULTING SINCE 1958

CONFIDENTIALITY NOTICE: This communication contains confidential information belonging to the sender and may be legally privileged. This communication is solely for the use of its intended recipient. If you are not the intended recipient, inform the sender of the error and remove this email from your system. If this transmission includes any technical information, design data, and/or recommendations, they are provided only as a matter of convenience and may not be used for final design and/or construction.





December 20, 2021

Project R210388.00

Dr. Joe Stahlman, THPO Seneca Nation of Indians Onõhsagwë: De' Cultural Center, 82 W. Hetzel Street Salamanca, NY 14779

Project Information FERC Docket No. *Pending* Ohio Valley Connector Expansion Project Equitrans, L.P. Greene County, Pennsylvania; Wetzel County, West Virginia; and Monroe County, Ohio

Dear Dr. Stahlman:

Equitrans, L.P. (Equitrans) recently sent you a letter introducing a new proposed natural gas project, the Ohio Valley Connector Expansion Project (Project). GAI Consultants, Inc. (GAI), on behalf of Equitrans, is contacting you with further information. A Project description is provided below, and a Project location map is attached. Equitrans has contracted GAI to provide environmental and cultural resources consulting services to support the federal, state, and local permitting for the Project.

Project Description

Equitrans is seeking a Certificate of Public Convenience and Necessity from the Federal Energy Regulatory Commission (FERC) pursuant to Section 7(c) of the Natural Gas Act (NGA) as amended, authorizing Equitrans to construct and operate the proposed Equitrans Ohio Valley Connector Expansion Project (Project) located in Greene County, Pennsylvania (PA); Wetzel County, West Virginia (WV); and, Monroe County, Ohio (OH).

The purpose of the Project is to increase the pipeline capacity of Equitrans' Mainline System, particularly for the transportation path from southwest PA to northern WV to eastern OH, to provide incremental gas supplies to connected third-party pipelines for subsequent delivery to expanding mid-continent and Gulf Coast markets. The scope of facilities currently includes the following proposed pipelines, associated aboveground facilities, access roads, cathodic protection, staging areas, and contractor/laydown yards:

- removal of the existing 3606 compressor and addition of two Taurus T-70 turbines at the existing Cygrymus Compressor Station with additional mechanical and electrical equipment to support the horsepower increase in Greene County, PA;
- addition of one Mars 100 compressor unit to support the sole existing Mars 100 compressor unit, at the extant Corona Compressor Station, with supplementary mechanical and electrical equipment to support the horsepower increase in Wetzel County, WV;
- addition of one Titan 130 to the two existing Taurus 70 compressor units at the existing Plasma Compressor Station with additional mechanical and electrical equipment to support the horsepower increase in Monroe County, OH;
- papproximately 0.5 mile of 16-inch-diameter natural gas pipeline (H-327) in Greene County, PA;
- approximately 0.5 mile of 12-inch-diameter natural gas pipeline (H-328) in Greene County, PA;
- approximately 3.7 miles of 24-inch-diameter natural gas pipeline (H-326) in Wetzel County, WV;
- approximately 129 feet (0.02 mile) of eight-inch-diameter natural gas pipeline (H-329) in Wetzel County, WV;
- approximately 0.7 mile of 16-inch-diameter natural gas pipeline (H-330) in Wetzel County, WV;
- approximately 0.09 mile of 16-inch-diameter natural gas pipeline (H-330 Spur) in Wetzel County, WV;
- approximately 160 feet (0.03 mile) of 12-inch-diameter natural gas pipeline (Logansport Spur) in Wetzel County, WV;
- b one deep anode groundbed and rectifier for cathodic protection in Greene County, PA;
- additional ancillary facilities, such as a valve yard, taps, and internal inspection device (e.g., pig) launchers and receivers in Greene County, PA;

- additional ancillary facilities, such as mainline valves (MLVs), valve yards, measuring equipment, and internal inspection device (e.g., pig) launchers and receivers in Wetzel County, WV;
- new and existing temporary and permanent access roads, staging/parking areas, and contractor yards in Greene County, PA and Wetzel County, WV; and
- existing permanent access road in Monroe County, OH.

Project Request

Equitrans and GAI are providing you this informational letter as part of the initial consultation process in accordance with Section 106 of the National Historic Preservation Act (36 CFR 800.2). While the regulations of the National Historic Preservation Act allow companies or consultants to gather information, FERC ultimately will be responsible for determinations. Additionally, FERC ultimately will be responsible for establishing a government-to-government relationship.

On behalf of Equitrans, GAI would like to take this opportunity to invite the Seneca Nation of Indians to participate in the review of this Project during FERC's filing process. We look forward to your involvement in the review of this important Project and appreciate your cooperation. If you have questions regarding this submission, please contact me at 412-399-5191 or via email at j.glenn@gaiconsultants.com.

Sincerely,

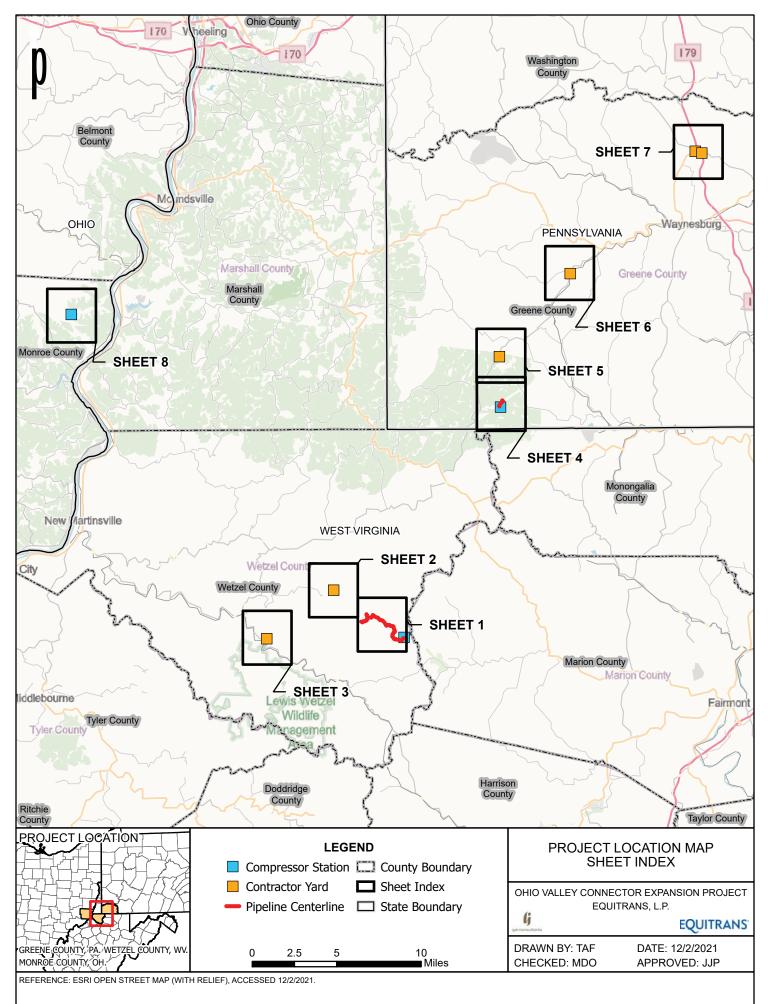
GAI Consultants, Inc.

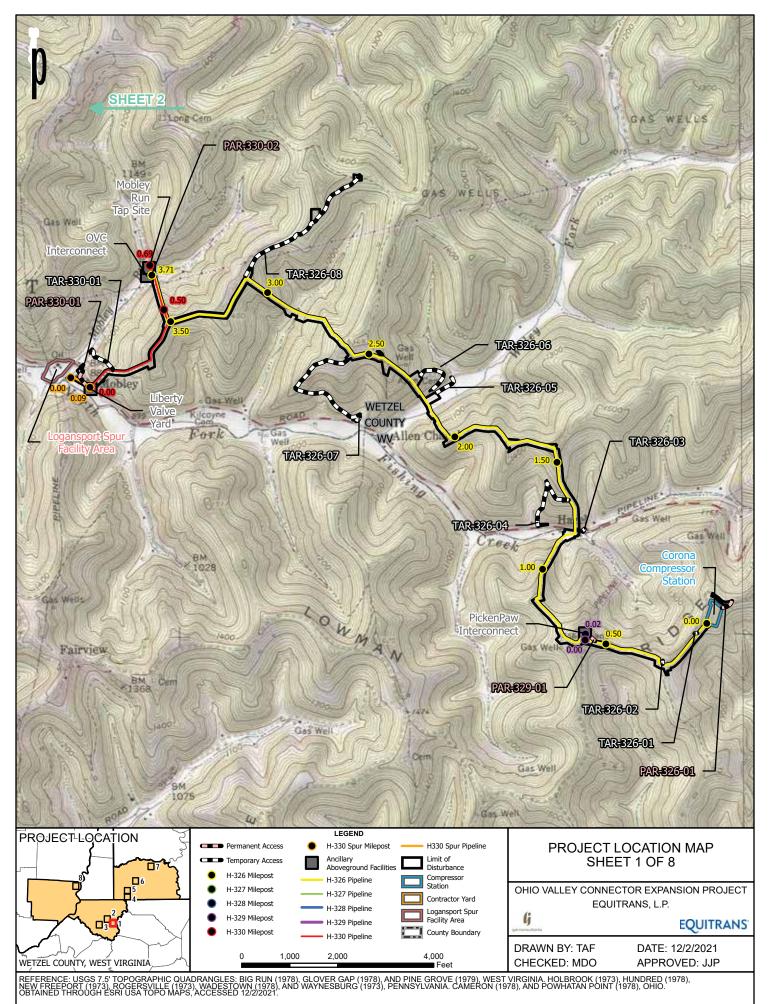
and then Manny Digitally signed by Jonathan Glenn

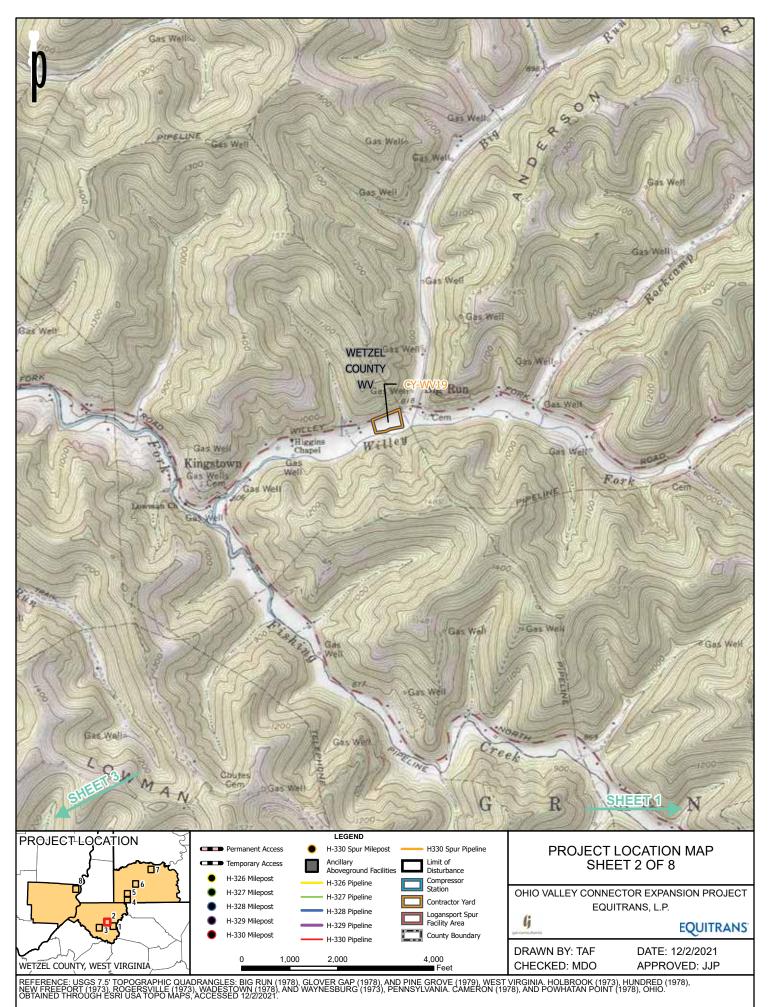
Jonathan Glenn, M.A., RPA Cultural Resources Manager

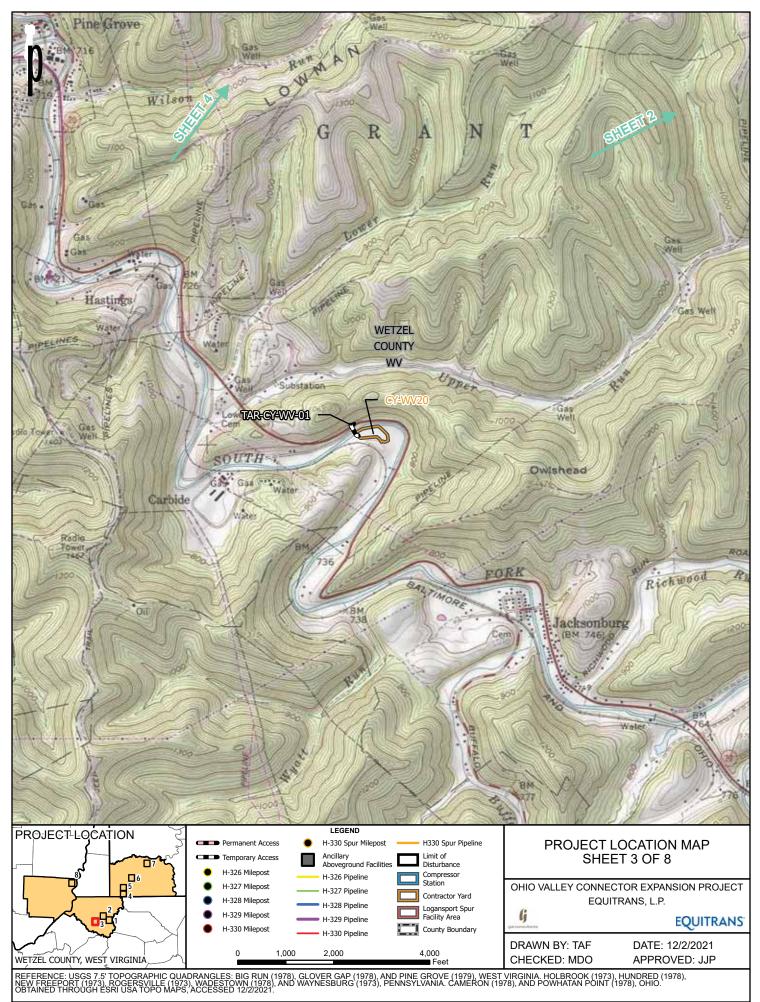
Attachments: Project Location Map

cc: Ms. Erin Debias, Equitrans Ms. Ashley Merks, Equitrans

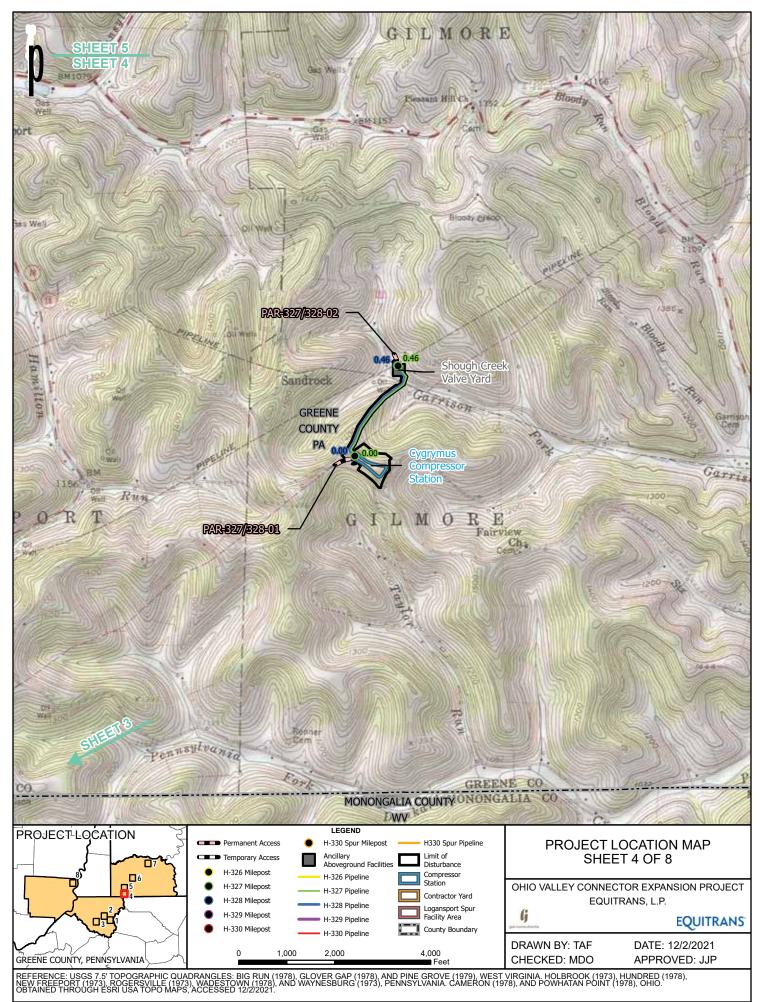


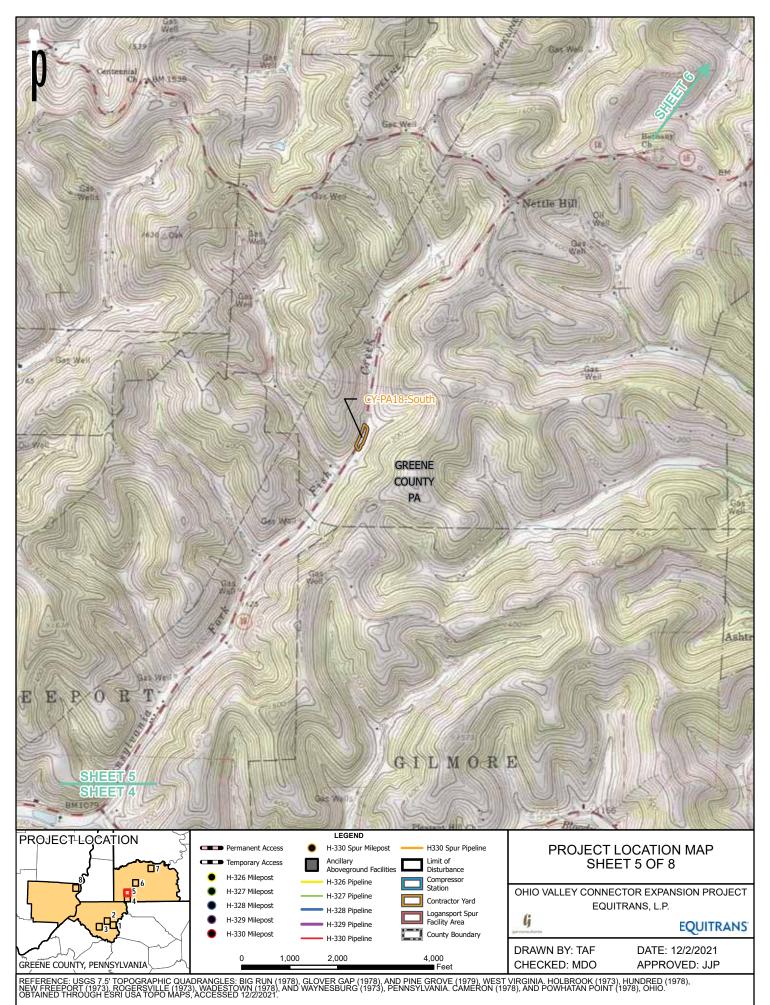


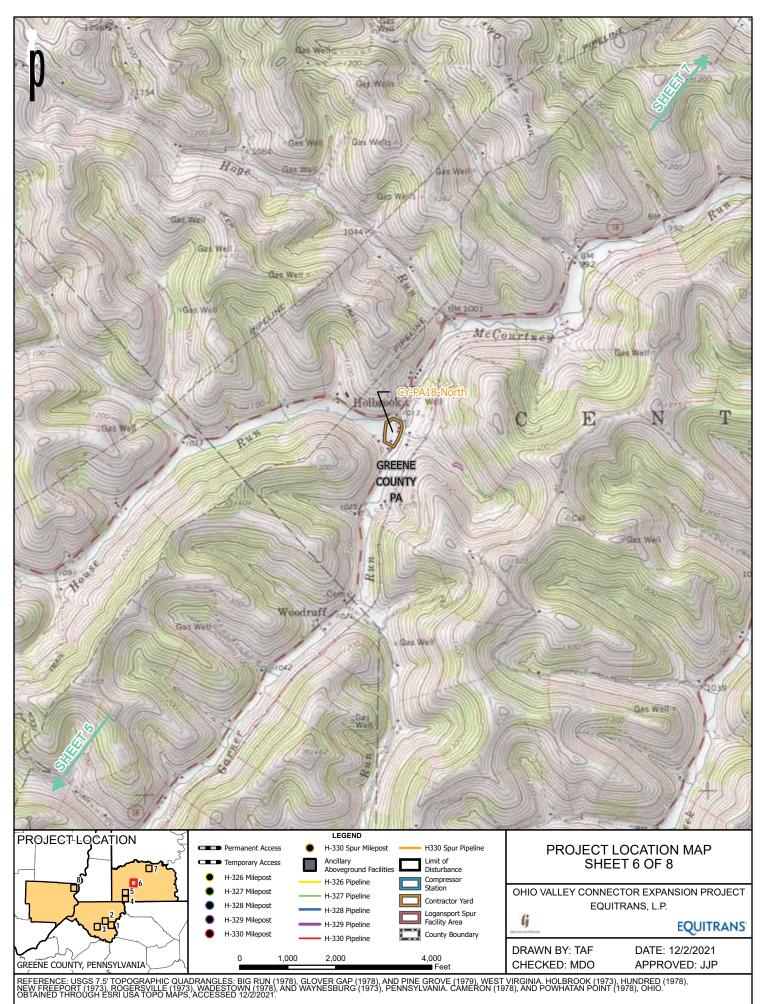


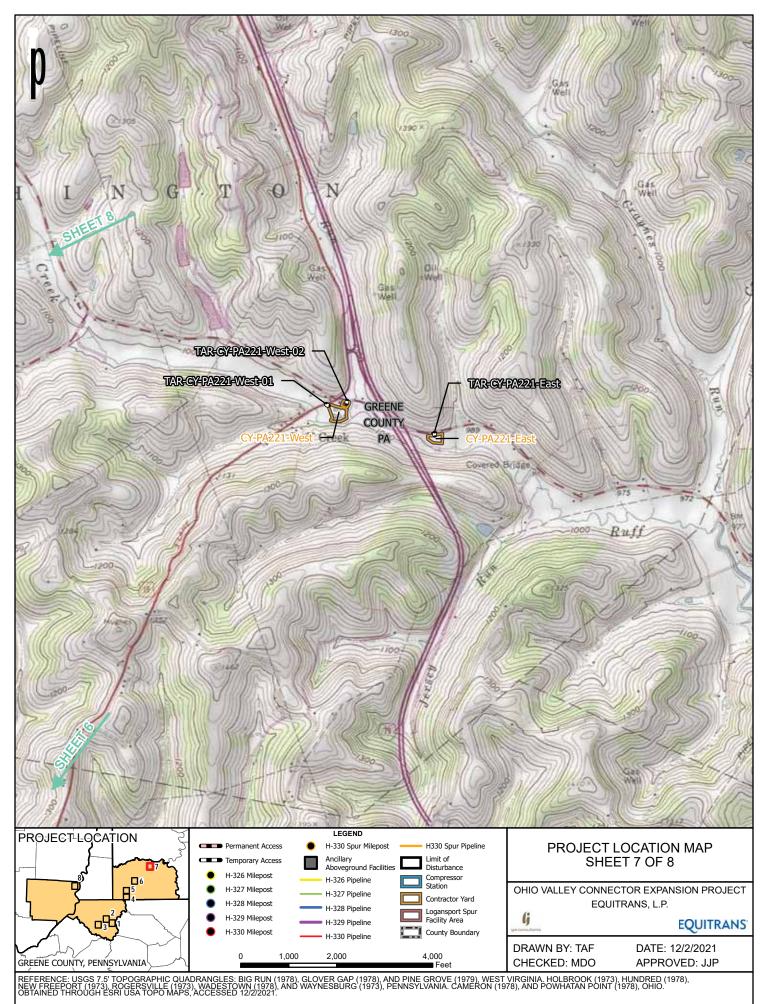


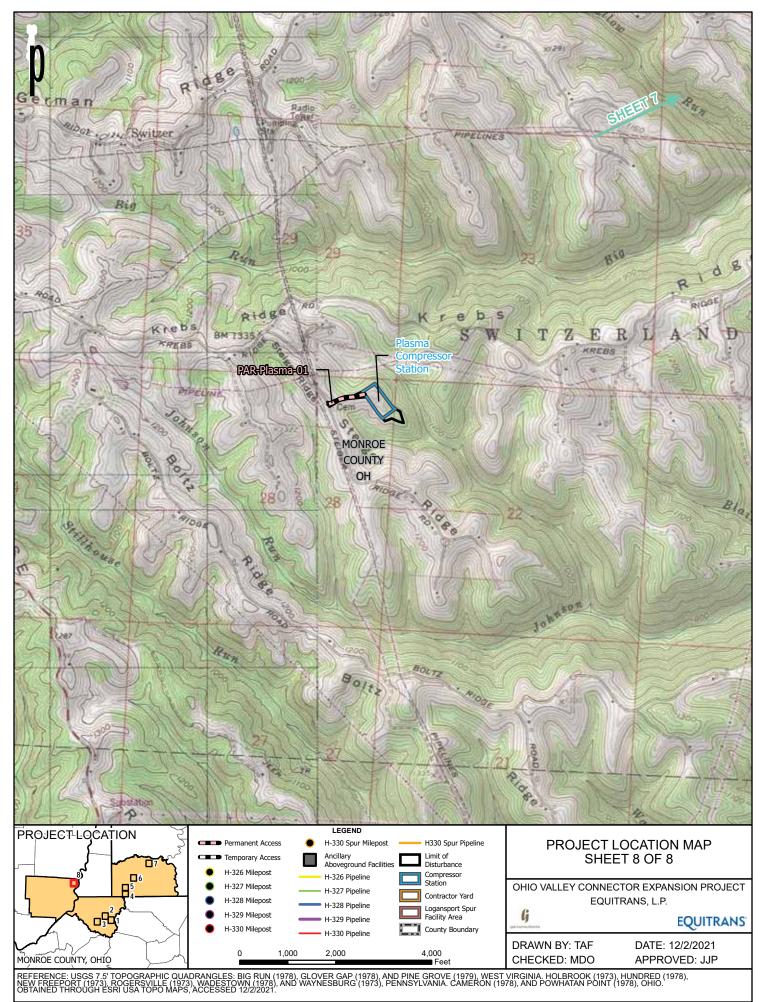
G:\R210388.00 - GIS\AGP\R210388_00_OVCX_USGS\R210388_00_OVCX_USGS.aprx\R210388_00_USGS_Project_Location_Map











Jonathan Glenn

From:	Jonathan Glenn
Sent:	Monday, December 20, 2021 12:59 PM
То:	'cassie@shawnee-tribe.com'
Cc:	Debias, Erin; Merks, Ashley; Jennifer Broush; Jason Palonis
Subject:	Ohio Valley Connector Expansion Project (cultural resources)
Attachments:	2021_12_20 - OVCX letter - Tribal submit - Shawnee (Harper, Administrator).pdf

Ms. Harper,

Equitrans, L.P. (Equitrans) recently sent you a letter introducing a new proposed natural gas project, the Ohio Valley Connector Expansion Project (Project). Equitrans will be seeking a Certificate of Public Convenience and Necessity from the Federal Energy Regulatory Commission (FERC) pursuant to Section 7(c) of the Natural Gas Act (NGA) as amended, authorizing Equitrans to construct and operate the proposed Project.

Attached is a letter with a Project description and Project location maps. A hardcopy of the letter has also been mailed to your office. This informational letter is being provided as part of the initial consultation process in accordance with Section 106 of the National Historic Preservation Act (36 CFR 800.2). While these regulations allow companies or consultants to gather information, FERC ultimately will be responsible for determinations. Additionally, FERC ultimately will be responsible for establishing a government-to-government relationship.

On behalf of Equitrans, GAI Consultants, Inc. would like to take this opportunity to invite you to participate in the review of this Project during FERC's filing process. We look forward to your involvement and appreciate your cooperation.

Sincerely,

Jonathan Glenn, M.A., RPA Cultural Resources Manager Office 412.399.5191 Mobile 412.735.9970 GAI Consultants, Inc., 385 East Waterfront Drive, Homestead, PA 15120-5005 Facebook | LinkedIn | Twitter | YouTube | News & Insights | gaiconsultants.com (412-476-2000)

GAI Consultants

ENGINEERING, PLANNING, AND ENVIRONMENTAL CONSULTING SINCE 1958

CONFIDENTIALITY NOTICE: This communication contains confidential information belonging to the sender and may be legally privileged. This communication is solely for the use of its intended recipient. If you are not the intended recipient, inform the sender of the error and remove this email from your system. If this transmission includes any technical information, design data, and/or recommendations, they are provided only as a matter of convenience and may not be used for final design and/or construction.



Pittsburgh Office 385 East Waterfront Drive Homestead, Pennsylvania 15120 T 412.476.2000F 412.476.2020

December 20, 2021

Project R210388.00

Ms. Cassie Harper, Tribal Administrator Shawnee Tribe P.O. Box 189, 29 South Highway 69a, Miami, OK 74355

Project Information FERC Docket No. *Pending* Ohio Valley Connector Expansion Project Equitrans, L.P. Greene County, Pennsylvania; Wetzel County, West Virginia; and Monroe County, Ohio

Dear Ms. Harper:

Equitrans, L.P. (Equitrans) recently sent you a letter introducing a new proposed natural gas project, the Ohio Valley Connector Expansion Project (Project). GAI Consultants, Inc. (GAI), on behalf of Equitrans, is contacting you with further information. A Project description is provided below, and a Project location map is attached. Equitrans has contracted GAI to provide environmental and cultural resources consulting services to support the federal, state, and local permitting for the Project.

Project Description

Equitrans is seeking a Certificate of Public Convenience and Necessity from the Federal Energy Regulatory Commission (FERC) pursuant to Section 7(c) of the Natural Gas Act (NGA) as amended, authorizing Equitrans to construct and operate the proposed Equitrans Ohio Valley Connector Expansion Project (Project) located in Greene County, Pennsylvania (PA); Wetzel County, West Virginia (WV); and, Monroe County, Ohio (OH).

The purpose of the Project is to increase the pipeline capacity of Equitrans' Mainline System, particularly for the transportation path from southwest PA to northern WV to eastern OH, to provide incremental gas supplies to connected third-party pipelines for subsequent delivery to expanding mid-continent and Gulf Coast markets. The scope of facilities currently includes the following proposed pipelines, associated aboveground facilities, access roads, cathodic protection, staging areas, and contractor/laydown yards:

- removal of the existing 3606 compressor and addition of two Taurus T-70 turbines at the existing Cygrymus Compressor Station with additional mechanical and electrical equipment to support the horsepower increase in Greene County, PA;
- addition of one Mars 100 compressor unit to support the sole existing Mars 100 compressor unit, at the extant Corona Compressor Station, with supplementary mechanical and electrical equipment to support the horsepower increase in Wetzel County, WV;
- addition of one Titan 130 to the two existing Taurus 70 compressor units at the existing Plasma Compressor Station with additional mechanical and electrical equipment to support the horsepower increase in Monroe County, OH;
- proximately 0.5 mile of 16-inch-diameter natural gas pipeline (H-327) in Greene County, PA;
- approximately 0.5 mile of 12-inch-diameter natural gas pipeline (H-328) in Greene County, PA;
- approximately 3.7 miles of 24-inch-diameter natural gas pipeline (H-326) in Wetzel County, WV;
- approximately 129 feet (0.02 mile) of eight-inch-diameter natural gas pipeline (H-329) in Wetzel County, WV;
- approximately 0.7 mile of 16-inch-diameter natural gas pipeline (H-330) in Wetzel County, WV;
- approximately 0.09 mile of 16-inch-diameter natural gas pipeline (H-330 Spur) in Wetzel County, WV;
- approximately 160 feet (0.03 mile) of 12-inch-diameter natural gas pipeline (Logansport Spur) in Wetzel County, WV;
- b one deep anode groundbed and rectifier for cathodic protection in Greene County, PA;
- additional ancillary facilities, such as a valve yard, taps, and internal inspection device (e.g., pig) launchers and receivers in Greene County, PA;

- additional ancillary facilities, such as mainline valves (MLVs), valve yards, measuring equipment, and internal inspection device (e.g., pig) launchers and receivers in Wetzel County, WV;
- new and existing temporary and permanent access roads, staging/parking areas, and contractor yards in Greene County, PA and Wetzel County, WV; and
- existing permanent access road in Monroe County, OH.

Project Request

Equitrans and GAI are providing you this informational letter as part of the initial consultation process in accordance with Section 106 of the National Historic Preservation Act (36 CFR 800.2). While the regulations of the National Historic Preservation Act allow companies or consultants to gather information, FERC ultimately will be responsible for determinations. Additionally, FERC ultimately will be responsible for establishing a government-to-government relationship.

On behalf of Equitrans, GAI would like to take this opportunity to invite the Shawnee Tribe to participate in the review of this Project during FERC's filing process. We look forward to your involvement in the review of this important Project and appreciate your cooperation. If you have questions regarding this submission, please contact me at 412-399-5191 or via email at j.glenn@gaiconsultants.com.

Sincerely,


GAI Consultants, Inc.


Jointhan Ilenny Digitally signed by


Jonathan Glenn, M.A., RPA Cultural Resources Manager


Attachments: Project Location Map

cc: Ms. Erin Debias, Equitrans Ms. Ashley Merks, Equitrans














G:\R210388.00 - GIS\AGP\R210388_00_OVCX_USGS\R210388_00_OVCX_USGS.aprx\R210388_00_USGS_Project_Location_Map











Jonathan Glenn

From:	Jonathan Glenn
Sent:	Monday, December 20, 2021 12:59 PM
То:	'tonya@shawnee-tribe.com'
Cc:	Debias, Erin; Merks, Ashley; Jennifer Broush; Jason Palonis
Subject:	Ohio Valley Connector Expansion Project (cultural resources)
Attachments:	2021_12_20 - OVCX letter - Tribal submit - Shawnee (Tipton, THPO).pdf

Ms. Tipton,

Equitrans, L.P. (Equitrans) recently sent you a letter introducing a new proposed natural gas project, the Ohio Valley Connector Expansion Project (Project). Equitrans will be seeking a Certificate of Public Convenience and Necessity from the Federal Energy Regulatory Commission (FERC) pursuant to Section 7(c) of the Natural Gas Act (NGA) as amended, authorizing Equitrans to construct and operate the proposed Project.

Attached is a letter with a Project description and Project location maps. A hardcopy of the letter has also been mailed to your office. This informational letter is being provided as part of the initial consultation process in accordance with Section 106 of the National Historic Preservation Act (36 CFR 800.2). While these regulations allow companies or consultants to gather information, FERC ultimately will be responsible for determinations. Additionally, FERC ultimately will be responsible for establishing a government-to-government relationship.

On behalf of Equitrans, GAI Consultants, Inc. would like to take this opportunity to invite you to participate in the review of this Project during FERC's filing process. We look forward to your involvement and appreciate your cooperation.

Sincerely,

Jonathan Glenn, M.A., RPA Cultural Resources Manager Office 412.399.5191 Mobile 412.735.9970 GAI Consultants, Inc., 385 East Waterfront Drive, Homestead, PA 15120-5005 Facebook | LinkedIn | Twitter | YouTube | News & Insights | gaiconsultants.com (412-476-2000)

GAI Consultants

ENGINEERING, PLANNING, AND ENVIRONMENTAL CONSULTING SINCE 1958

CONFIDENTIALITY NOTICE: This communication contains confidential information belonging to the sender and may be legally privileged. This communication is solely for the use of its intended recipient. If you are not the intended recipient, inform the sender of the error and remove this email from your system. If this transmission includes any technical information, design data, and/or recommendations, they are provided only as a matter of convenience and may not be used for final design and/or construction.



Pittsburgh Office 385 East Waterfront Drive Homestead, Pennsylvania 15120 ⊤ 412.476.2000F 412.476.2020

December 20, 2021

Project R210388.00

Ms. Tonya Tipton, THPO Shawnee Tribe P.O. Box 189, 29 South Highway 69a, Miami, OK 74355

Project Information FERC Docket No. *Pending* Ohio Valley Connector Expansion Project Equitrans, L.P. Greene County, Pennsylvania; Wetzel County, West Virginia; and Monroe County, Ohio

Dear Ms. Tipton:

Equitrans, L.P. (Equitrans) recently sent you a letter introducing a new proposed natural gas project, the Ohio Valley Connector Expansion Project (Project). GAI Consultants, Inc. (GAI), on behalf of Equitrans, is contacting you with further information. A Project description is provided below, and a Project location map is attached. Equitrans has contracted GAI to provide environmental and cultural resources consulting services to support the federal, state, and local permitting for the Project.

Project Description

Equitrans is seeking a Certificate of Public Convenience and Necessity from the Federal Energy Regulatory Commission (FERC) pursuant to Section 7(c) of the Natural Gas Act (NGA) as amended, authorizing Equitrans to construct and operate the proposed Equitrans Ohio Valley Connector Expansion Project (Project) located in Greene County, Pennsylvania (PA); Wetzel County, West Virginia (WV); and, Monroe County, Ohio (OH).

The purpose of the Project is to increase the pipeline capacity of Equitrans' Mainline System, particularly for the transportation path from southwest PA to northern WV to eastern OH, to provide incremental gas supplies to connected third-party pipelines for subsequent delivery to expanding mid-continent and Gulf Coast markets. The scope of facilities currently includes the following proposed pipelines, associated aboveground facilities, access roads, cathodic protection, staging areas, and contractor/laydown yards:

- removal of the existing 3606 compressor and addition of two Taurus T-70 turbines at the existing Cygrymus Compressor Station with additional mechanical and electrical equipment to support the horsepower increase in Greene County, PA;
- addition of one Mars 100 compressor unit to support the sole existing Mars 100 compressor unit, at the extant Corona Compressor Station, with supplementary mechanical and electrical equipment to support the horsepower increase in Wetzel County, WV;
- addition of one Titan 130 to the two existing Taurus 70 compressor units at the existing Plasma Compressor Station with additional mechanical and electrical equipment to support the horsepower increase in Monroe County, OH;
- proximately 0.5 mile of 16-inch-diameter natural gas pipeline (H-327) in Greene County, PA;
- approximately 0.5 mile of 12-inch-diameter natural gas pipeline (H-328) in Greene County, PA;
- approximately 3.7 miles of 24-inch-diameter natural gas pipeline (H-326) in Wetzel County, WV;
- approximately 129 feet (0.02 mile) of eight-inch-diameter natural gas pipeline (H-329) in Wetzel County, WV;
- approximately 0.7 mile of 16-inch-diameter natural gas pipeline (H-330) in Wetzel County, WV;
- ▶ approximately 0.09 mile of 16-inch-diameter natural gas pipeline (H-330 Spur) in Wetzel County, WV;
- approximately 160 feet (0.03 mile) of 12-inch-diameter natural gas pipeline (Logansport Spur) in Wetzel County, WV;
- b one deep anode groundbed and rectifier for cathodic protection in Greene County, PA;
- additional ancillary facilities, such as a valve yard, taps, and internal inspection device (e.g., pig) launchers and receivers in Greene County, PA;

- additional ancillary facilities, such as mainline valves (MLVs), valve yards, measuring equipment, and internal inspection device (e.g., pig) launchers and receivers in Wetzel County, WV;
- new and existing temporary and permanent access roads, staging/parking areas, and contractor yards in Greene County, PA and Wetzel County, WV; and
- existing permanent access road in Monroe County, OH.

Project Request

Equitrans and GAI are providing you this informational letter as part of the initial consultation process in accordance with Section 106 of the National Historic Preservation Act (36 CFR 800.2). While the regulations of the National Historic Preservation Act allow companies or consultants to gather information, FERC ultimately will be responsible for determinations. Additionally, FERC ultimately will be responsible for establishing a government-to-government relationship.

On behalf of Equitrans, GAI would like to take this opportunity to invite the Shawnee Tribe to participate in the review of this Project during FERC's filing process. We look forward to your involvement in the review of this important Project and appreciate your cooperation. If you have questions regarding this submission, please contact me at 412-399-5191 or via email at j.glenn@gaiconsultants.com.

Sincerely,


GAI Consultants, Inc.


Touthan Ilenn Jonathan Glenn


Jonathan Glenn, M.A., RPA Cultural Resources Manager


Attachments: Project Location Map

cc: Ms. Erin Debias, Equitrans Ms. Ashley Merks, Equitrans














G:\R210388.00 - GIS\AGP\R210388_00_OVCX_USGS\R210388_00_OVCX_USGS.aprx\R210388_00_USGS_Project_Location_Map











Jonathan Glenn

From:	Jonathan Glenn
Sent:	Monday, December 20, 2021 12:59 PM
То:	'darren.bonaparte@srmt-nsn.gov'
Cc:	Debias, Erin; Merks, Ashley; Jennifer Broush; Jason Palonis
Subject:	Ohio Valley Connector Expansion Project (cultural resources)
Attachments:	2021_12_20 - OVCX letter - Tribal submit - St Regis Mohawk (Bonaparte, THPO).pdf

Mr. Bonaparte,

Equitrans, L.P. (Equitrans) recently sent you a letter introducing a new proposed natural gas project, the Ohio Valley Connector Expansion Project (Project). Equitrans will be seeking a Certificate of Public Convenience and Necessity from the Federal Energy Regulatory Commission (FERC) pursuant to Section 7(c) of the Natural Gas Act (NGA) as amended, authorizing Equitrans to construct and operate the proposed Project.

Attached is a letter with a Project description and Project location maps. A hardcopy of the letter has also been mailed to your office. This informational letter is being provided as part of the initial consultation process in accordance with Section 106 of the National Historic Preservation Act (36 CFR 800.2). While these regulations allow companies or consultants to gather information, FERC ultimately will be responsible for determinations. Additionally, FERC ultimately will be responsible for establishing a government-to-government relationship.

On behalf of Equitrans, GAI Consultants, Inc. would like to take this opportunity to invite you to participate in the review of this Project during FERC's filing process. We look forward to your involvement and appreciate your cooperation.

Sincerely,

Jonathan Glenn, M.A., RPA Cultural Resources Manager Office 412.399.5191 Mobile 412.735.9970 GAI Consultants, Inc., 385 East Waterfront Drive, Homestead, PA 15120-5005 Facebook | LinkedIn | Twitter | YouTube | News & Insights | gaiconsultants.com (412-476-2000)

GAI Consultants

ENGINEERING, PLANNING, AND ENVIRONMENTAL CONSULTING SINCE 1958

CONFIDENTIALITY NOTICE: This communication contains confidential information belonging to the sender and may be legally privileged. This communication is solely for the use of its intended recipient. If you are not the intended recipient, inform the sender of the error and remove this email from your system. If this transmission includes any technical information, design data, and/or recommendations, they are provided only as a matter of convenience and may not be used for final design and/or construction.



December 20, 2021

Project R210388.00

Mr. Darren Bonaparte, THPO Saint Regis Mohawk Tribe 71 Margaret Terrance Memorial Way, Community Building Akwesasne, NY 13655

Project Information FERC Docket No. *Pending* Ohio Valley Connector Expansion Project Equitrans, L.P. Greene County, Pennsylvania; Wetzel County, West Virginia; and Monroe County, Ohio

Dear Mr. Bonaparte:

Equitrans, L.P. (Equitrans) recently sent you a letter introducing a new proposed natural gas project, the Ohio Valley Connector Expansion Project (Project). GAI Consultants, Inc. (GAI), on behalf of Equitrans, is contacting you with further information. A Project description is provided below, and a Project location map is attached. Equitrans has contracted GAI to provide environmental and cultural resources consulting services to support the federal, state, and local permitting for the Project.

Project Description

Equitrans is seeking a Certificate of Public Convenience and Necessity from the Federal Energy Regulatory Commission (FERC) pursuant to Section 7(c) of the Natural Gas Act (NGA) as amended, authorizing Equitrans to construct and operate the proposed Equitrans Ohio Valley Connector Expansion Project (Project) located in Greene County, Pennsylvania (PA); Wetzel County, West Virginia (WV); and, Monroe County, Ohio (OH).

The purpose of the Project is to increase the pipeline capacity of Equitrans' Mainline System, particularly for the transportation path from southwest PA to northern WV to eastern OH, to provide incremental gas supplies to connected third-party pipelines for subsequent delivery to expanding mid-continent and Gulf Coast markets. The scope of facilities currently includes the following proposed pipelines, associated aboveground facilities, access roads, cathodic protection, staging areas, and contractor/laydown yards:

- removal of the existing 3606 compressor and addition of two Taurus T-70 turbines at the existing Cygrymus Compressor Station with additional mechanical and electrical equipment to support the horsepower increase in Greene County, PA;
- addition of one Mars 100 compressor unit to support the sole existing Mars 100 compressor unit, at the extant Corona Compressor Station, with supplementary mechanical and electrical equipment to support the horsepower increase in Wetzel County, WV;
- addition of one Titan 130 to the two existing Taurus 70 compressor units at the existing Plasma Compressor Station with additional mechanical and electrical equipment to support the horsepower increase in Monroe County, OH;
- approximately 0.5 mile of 16-inch-diameter natural gas pipeline (H-327) in Greene County, PA;
- approximately 0.5 mile of 12-inch-diameter natural gas pipeline (H-328) in Greene County, PA;
- approximately 3.7 miles of 24-inch-diameter natural gas pipeline (H-326) in Wetzel County, WV;
- approximately 129 feet (0.02 mile) of eight-inch-diameter natural gas pipeline (H-329) in Wetzel County, WV;
- approximately 0.7 mile of 16-inch-diameter natural gas pipeline (H-330) in Wetzel County, WV;
- approximately 0.09 mile of 16-inch-diameter natural gas pipeline (H-330 Spur) in Wetzel County, WV;
- approximately 160 feet (0.03 mile) of 12-inch-diameter natural gas pipeline (Logansport Spur) in Wetzel County, WV;
- one deep anode groundbed and rectifier for cathodic protection in Greene County, PA;
- additional ancillary facilities, such as a valve yard, taps, and internal inspection device (e.g., pig) launchers and receivers in Greene County, PA;

- additional ancillary facilities, such as mainline valves (MLVs), valve yards, measuring equipment, and internal inspection device (e.g., pig) launchers and receivers in Wetzel County, WV;
- new and existing temporary and permanent access roads, staging/parking areas, and contractor yards in Greene County, PA and Wetzel County, WV; and
- existing permanent access road in Monroe County, OH.

Project Request

Equitrans and GAI are providing you this informational letter as part of the initial consultation process in accordance with Section 106 of the National Historic Preservation Act (36 CFR 800.2). While the regulations of the National Historic Preservation Act allow companies or consultants to gather information, FERC ultimately will be responsible for determinations. Additionally, FERC ultimately will be responsible for establishing a government-to-government relationship.

On behalf of Equitrans, GAI would like to take this opportunity to invite the Saint Regis Mohawk Tribe to participate in the review of this Project during FERC's filing process. We look forward to your involvement in the review of this important Project and appreciate your cooperation. If you have questions regarding this submission, please contact me at 412-399-5191 or via email at j.glenn@gaiconsultants.com.

Sincerely,

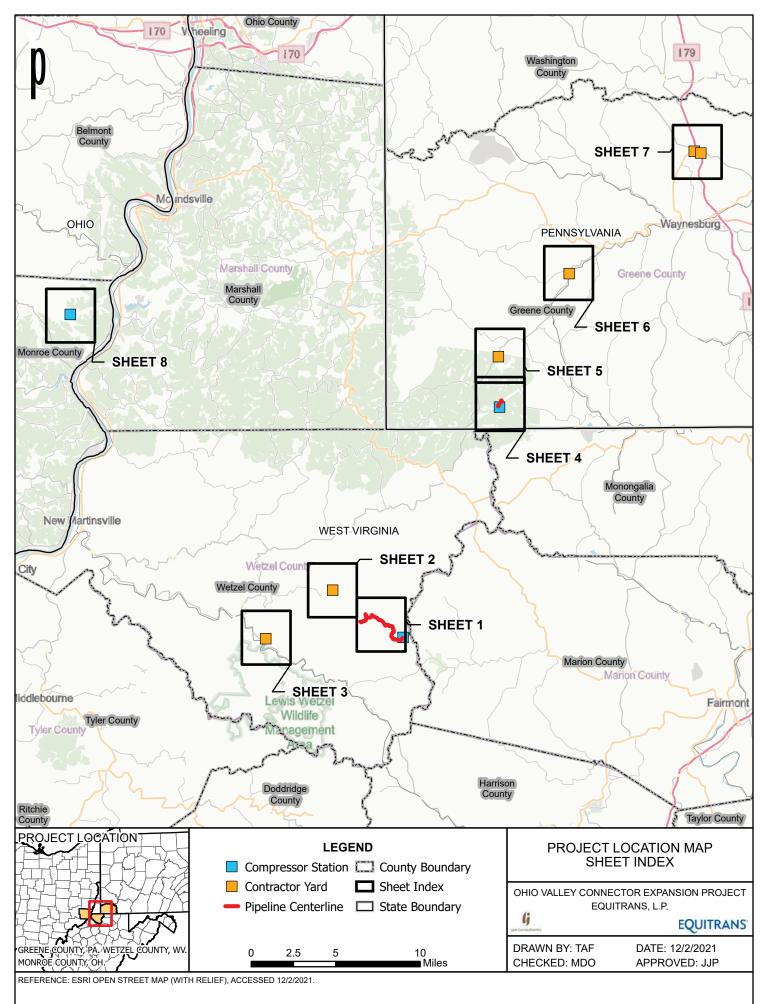
GAI Consultants, Inc.

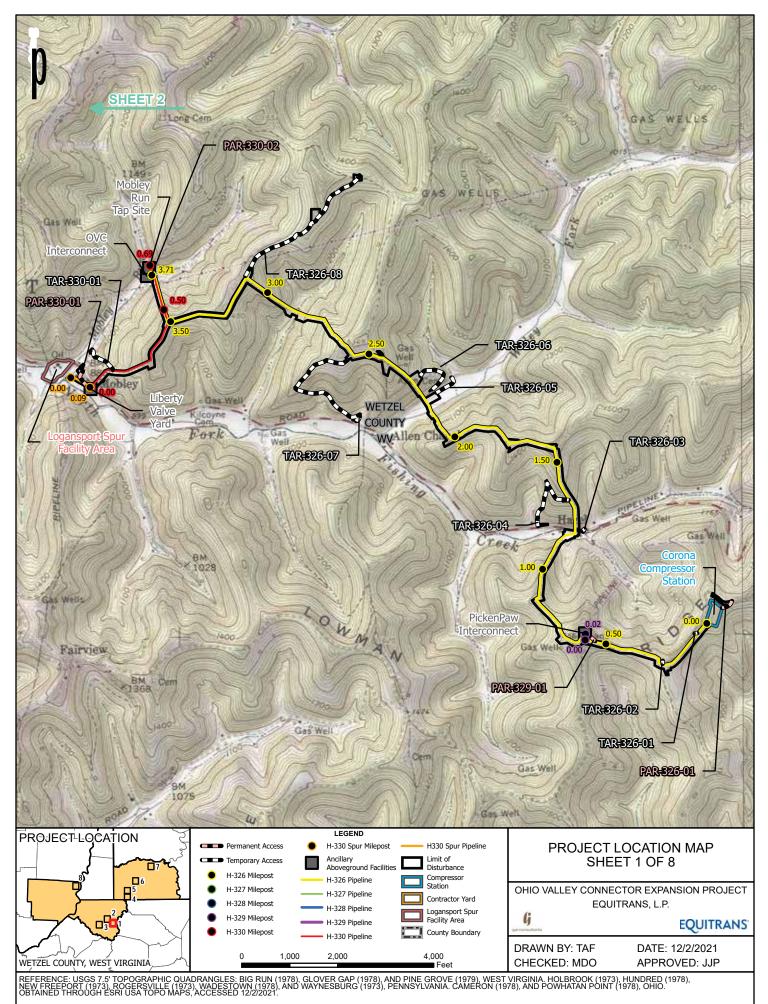
Jonathan Slenny Jonathan Glenn

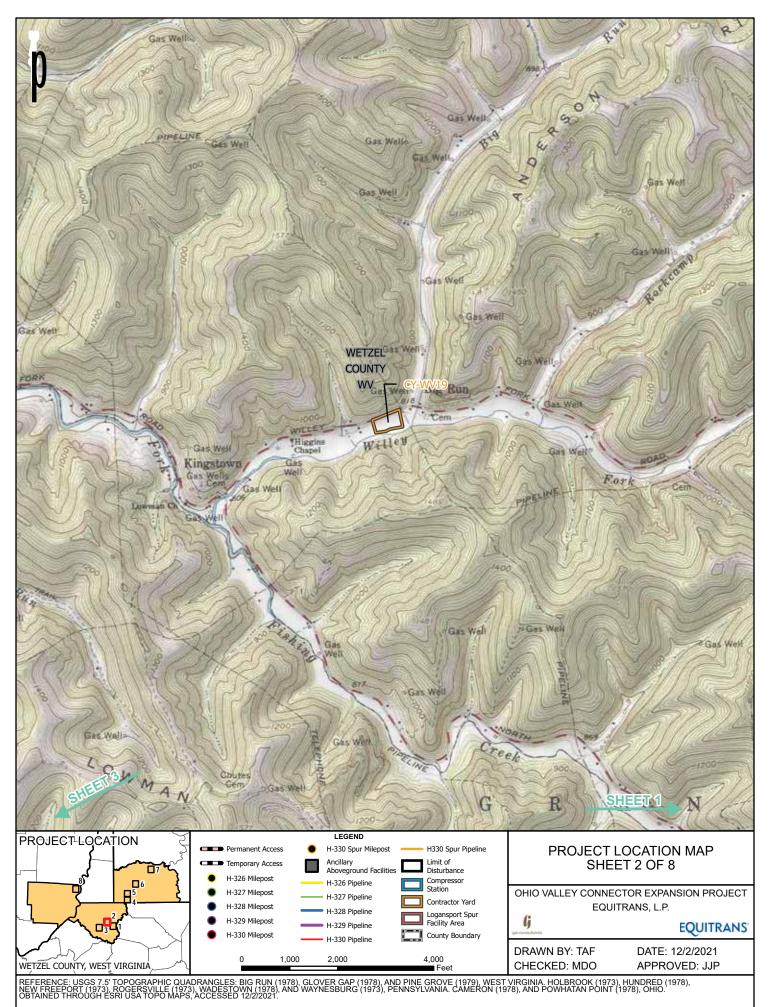
Jonathan Glenn, M.A., RPA Cultural Resources Manager

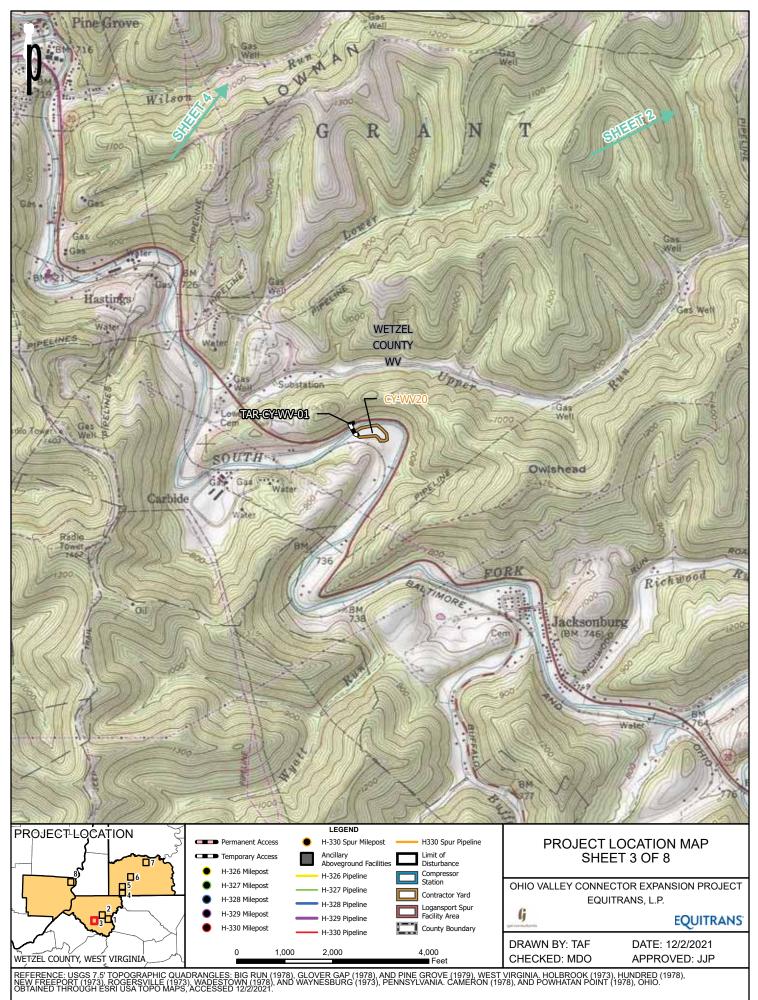
Attachments: Project Location Map

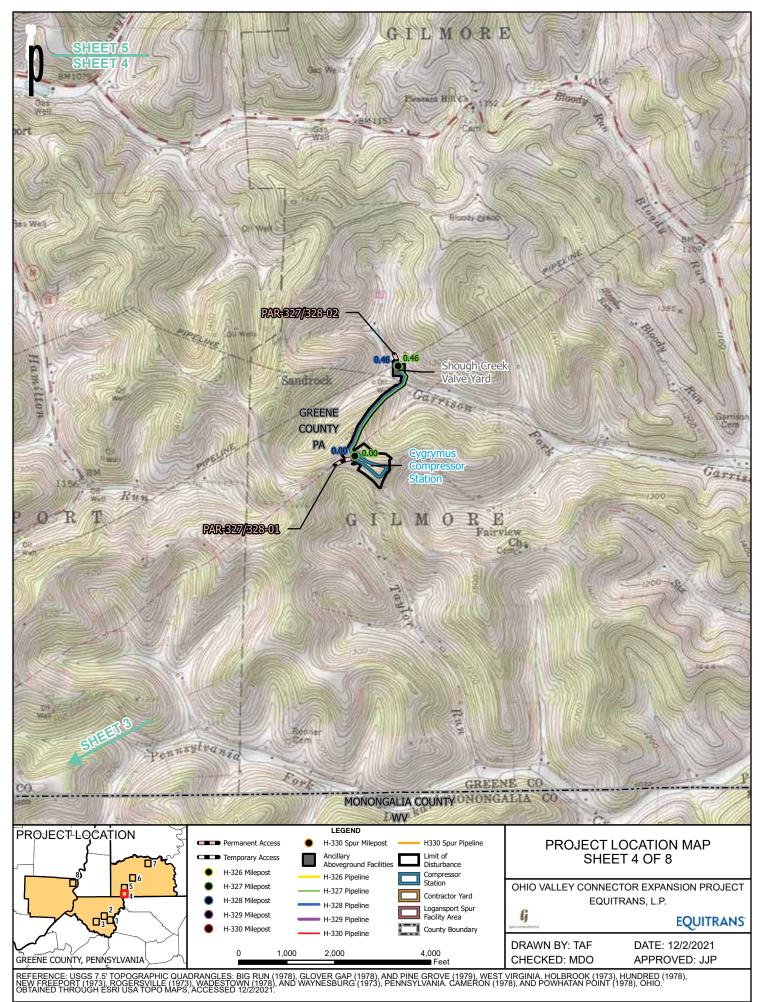
cc: Ms. Erin Debias, Equitrans Ms. Ashley Merks, Equitrans

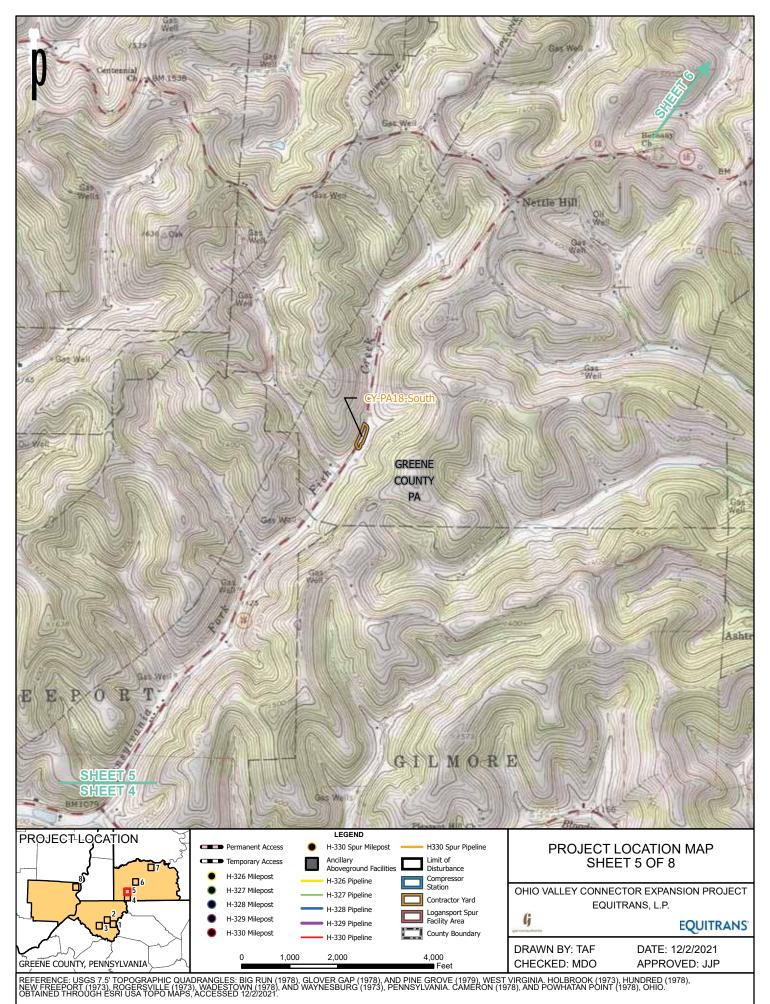


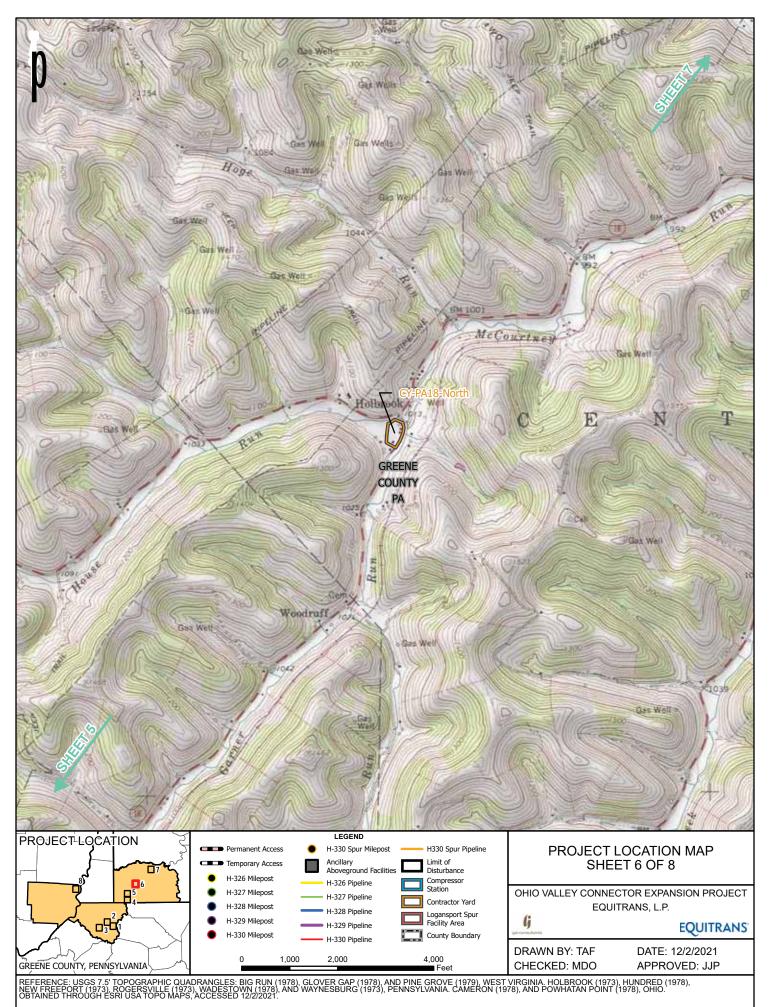


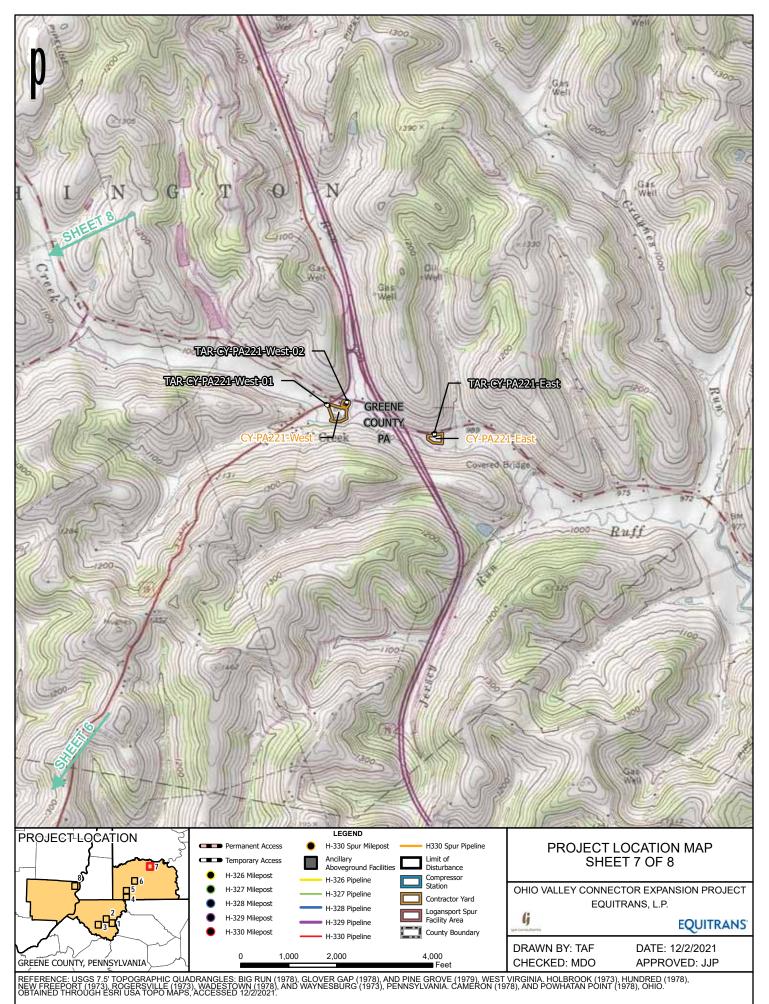


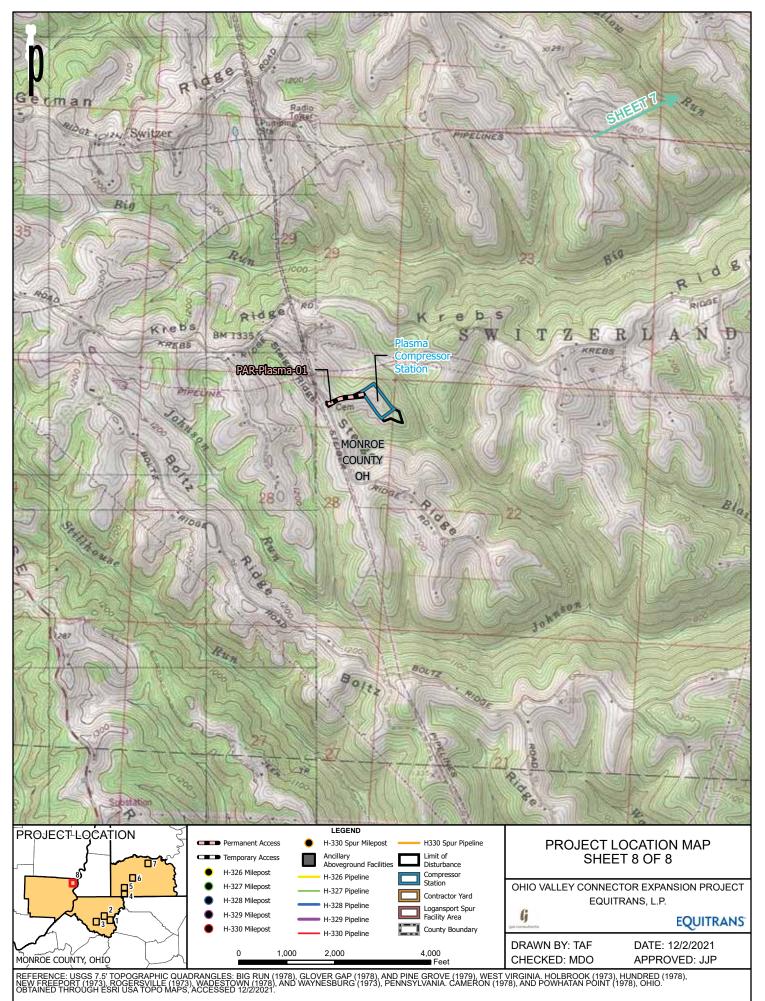












G:\R210388.00 - GIS\AGP\R210388_00_OVCX_USGS\R210388_00_OVCX_USGS.aprx\R210388_00_USGS_Project_Location_Map

Jonathan Glenn

From:	Jonathan Glenn
Sent:	Monday, December 20, 2021 12:59 PM
То:	abero@srmt-nsn.gov
Cc:	Debias, Erin; Merks, Ashley; Jennifer Broush; Jason Palonis
Subject:	Ohio Valley Connector Expansion Project (cultural resources)
Attachments:	2021_12_20 - OVCX letter - Tribal submit - St Regis Mohawk (Cook, Chief).pdf

Ms. Cook,

Equitrans, L.P. (Equitrans) recently sent you a letter introducing a new proposed natural gas project, the Ohio Valley Connector Expansion Project (Project). Equitrans will be seeking a Certificate of Public Convenience and Necessity from the Federal Energy Regulatory Commission (FERC) pursuant to Section 7(c) of the Natural Gas Act (NGA) as amended, authorizing Equitrans to construct and operate the proposed Project.

Attached is a letter with a Project description and Project location maps. A hardcopy of the letter has also been mailed to your office. This informational letter is being provided as part of the initial consultation process in accordance with Section 106 of the National Historic Preservation Act (36 CFR 800.2). While these regulations allow companies or consultants to gather information, FERC ultimately will be responsible for determinations. Additionally, FERC ultimately will be responsible for establishing a government-to-government relationship.

On behalf of Equitrans, GAI Consultants, Inc. would like to take this opportunity to invite you to participate in the review of this Project during FERC's filing process. We look forward to your involvement and appreciate your cooperation.

Sincerely,

Jonathan Glenn, M.A., RPA Cultural Resources Manager Office 412.399.5191 Mobile 412.735.9970 GAI Consultants, Inc., 385 East Waterfront Drive, Homestead, PA 15120-5005 Facebook | LinkedIn | Twitter | YouTube | News & Insights | gaiconsultants.com (412-476-2000)

GAI Consultants

ENGINEERING, PLANNING, AND ENVIRONMENTAL CONSULTING SINCE 1958

CONFIDENTIALITY NOTICE: This communication contains confidential information belonging to the sender and may be legally privileged. This communication is solely for the use of its intended recipient. If you are not the intended recipient, inform the sender of the error and remove this email from your system. If this transmission includes any technical information, design data, and/or recommendations, they are provided only as a matter of convenience and may not be used for final design and/or construction.



Pittsburgh Office 385 East Waterfront Drive Homestead, Pennsylvania 15120 ⊤ 412.476.2000F 412.476.2020

December 20, 2021

Project R210388.00

Ms. Beverly Kiohawiton Cook, Chief Saint Regis Mohawk Tribe 71 Margaret Terrance Memorial Way, Akwesasne, NY 13655

Project Information FERC Docket No. *Pending* Ohio Valley Connector Expansion Project Equitrans, L.P. Greene County, Pennsylvania; Wetzel County, West Virginia; and Monroe County, Ohio

Dear Ms. Cook:

Equitrans, L.P. (Equitrans) recently sent you a letter introducing a new proposed natural gas project, the Ohio Valley Connector Expansion Project (Project). GAI Consultants, Inc. (GAI), on behalf of Equitrans, is contacting you with further information. A Project description is provided below, and a Project location map is attached. Equitrans has contracted GAI to provide environmental and cultural resources consulting services to support the federal, state, and local permitting for the Project.

Project Description

Equitrans is seeking a Certificate of Public Convenience and Necessity from the Federal Energy Regulatory Commission (FERC) pursuant to Section 7(c) of the Natural Gas Act (NGA) as amended, authorizing Equitrans to construct and operate the proposed Equitrans Ohio Valley Connector Expansion Project (Project) located in Greene County, Pennsylvania (PA); Wetzel County, West Virginia (WV); and, Monroe County, Ohio (OH).

The purpose of the Project is to increase the pipeline capacity of Equitrans' Mainline System, particularly for the transportation path from southwest PA to northern WV to eastern OH, to provide incremental gas supplies to connected third-party pipelines for subsequent delivery to expanding mid-continent and Gulf Coast markets. The scope of facilities currently includes the following proposed pipelines, associated aboveground facilities, access roads, cathodic protection, staging areas, and contractor/laydown yards:

- removal of the existing 3606 compressor and addition of two Taurus T-70 turbines at the existing Cygrymus Compressor Station with additional mechanical and electrical equipment to support the horsepower increase in Greene County, PA;
- addition of one Mars 100 compressor unit to support the sole existing Mars 100 compressor unit, at the extant Corona Compressor Station, with supplementary mechanical and electrical equipment to support the horsepower increase in Wetzel County, WV;
- addition of one Titan 130 to the two existing Taurus 70 compressor units at the existing Plasma Compressor Station with additional mechanical and electrical equipment to support the horsepower increase in Monroe County, OH;
- approximately 0.5 mile of 16-inch-diameter natural gas pipeline (H-327) in Greene County, PA;
- approximately 0.5 mile of 12-inch-diameter natural gas pipeline (H-328) in Greene County, PA;
- approximately 3.7 miles of 24-inch-diameter natural gas pipeline (H-326) in Wetzel County, WV;
- approximately 129 feet (0.02 mile) of eight-inch-diameter natural gas pipeline (H-329) in Wetzel County, WV;
- approximately 0.7 mile of 16-inch-diameter natural gas pipeline (H-330) in Wetzel County, WV;
- approximately 0.09 mile of 16-inch-diameter natural gas pipeline (H-330 Spur) in Wetzel County, WV;
- approximately 160 feet (0.03 mile) of 12-inch-diameter natural gas pipeline (Logansport Spur) in Wetzel County, WV;
- b one deep anode groundbed and rectifier for cathodic protection in Greene County, PA;
- additional ancillary facilities, such as a valve yard, taps, and internal inspection device (e.g., pig) launchers and receivers in Greene County, PA;

- additional ancillary facilities, such as mainline valves (MLVs), valve yards, measuring equipment, and internal inspection device (e.g., pig) launchers and receivers in Wetzel County, WV;
- new and existing temporary and permanent access roads, staging/parking areas, and contractor yards in Greene County, PA and Wetzel County, WV; and
- existing permanent access road in Monroe County, OH.

Project Request

Equitrans and GAI are providing you this informational letter as part of the initial consultation process in accordance with Section 106 of the National Historic Preservation Act (36 CFR 800.2). While the regulations of the National Historic Preservation Act allow companies or consultants to gather information, FERC ultimately will be responsible for determinations. Additionally, FERC ultimately will be responsible for establishing a government-to-government relationship.

On behalf of Equitrans, GAI would like to take this opportunity to invite the Saint Regis Mohawk Tribe to participate in the review of this Project during FERC's filing process. We look forward to your involvement in the review of this important Project and appreciate your cooperation. If you have questions regarding this submission, please contact me at 412-399-5191 or via email at j.glenn@gaiconsultants.com.


Sincerely,


GAI Consultants, Inc.


Digitally signed by Jonathan Glenn


Jonathan Glenn, M.A., RPA Cultural Resources Manager


- Attachments: Project Location Map
- cc: Ms. Erin Debias, Equitrans Ms. Ashley Merks, Equitrans







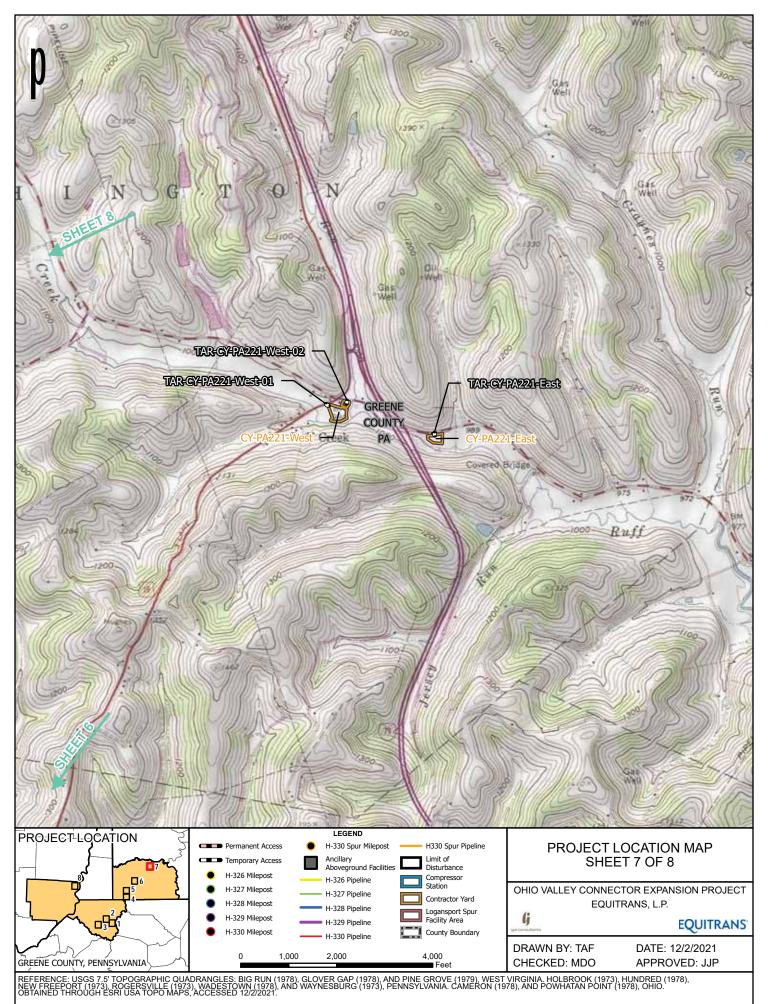















G:\R210388.00 - GIS\AGP\R210388_00_OVCX_USGS\R210388_00_OVCX_USGS.aprx\R210388_00_USGS_Project_Location_Map